

OFFERED FOR SALE

FISHER TRACT

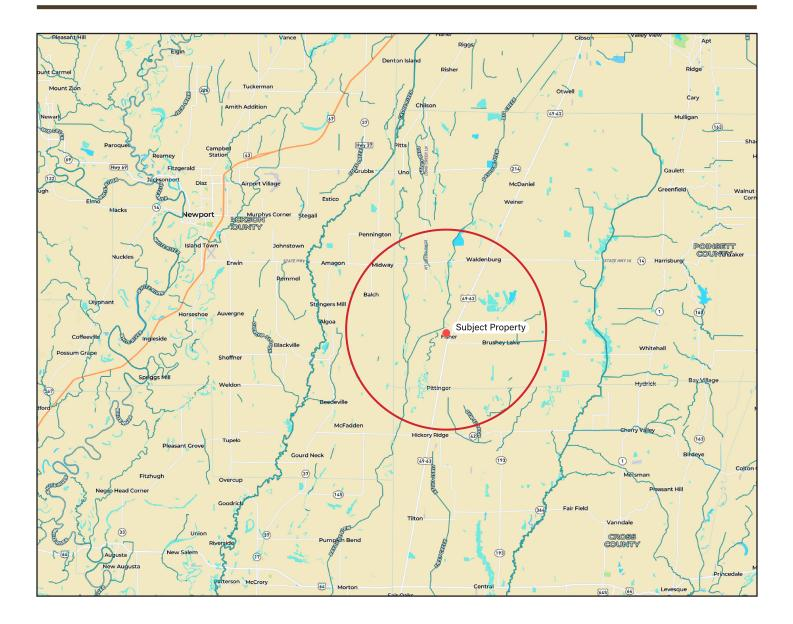
- Whitetail deer and duck Hunting near Bayou DeView -

40.0^(+/-) Total Acres | Poinsett County, Arkansas



AGRICULTURAL & RECREATIONAL PROPERTIES

LOCATION





One Riverfront Place US Bank Building - Eighth Floor North Little Rock, AR 72114 (501) 519-3336

CONTACT: JOEL WHICKER M: 501-658-0658 E: joel@alluvialland.com

NOTICE: Joel Whicker holds an ownership position and is the listing agent in the property delineated in this offering prospectus.

WWW.ALLUVIALLAND.COM

DISCLAIMER: Alluvial Land Company is the Exclusive Agent for the property described herein. This offering prospectus and all information contained herein is believed to be correct; however, we make no guarantee as to its accuracy. Prospective buyers are urged to inspect the property and perform their own independent due diligence. Alluvial Land Company and its agents assume no liability as to errors, omissions or investment results. All information is approximate.

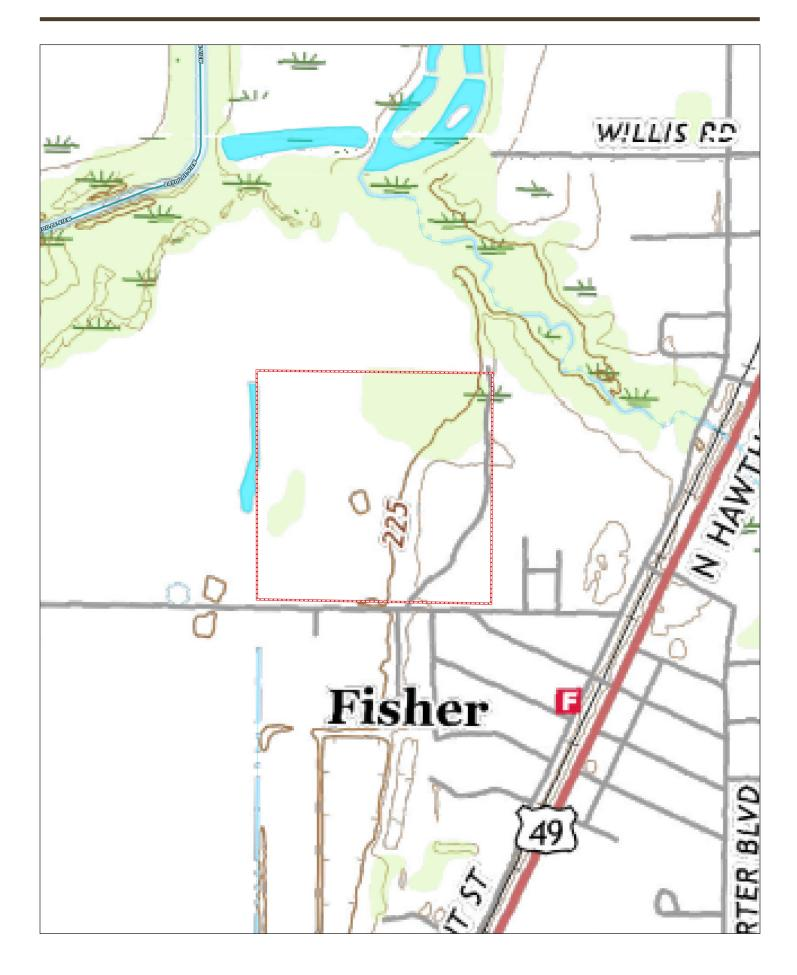
SUBJECT PROPERTY



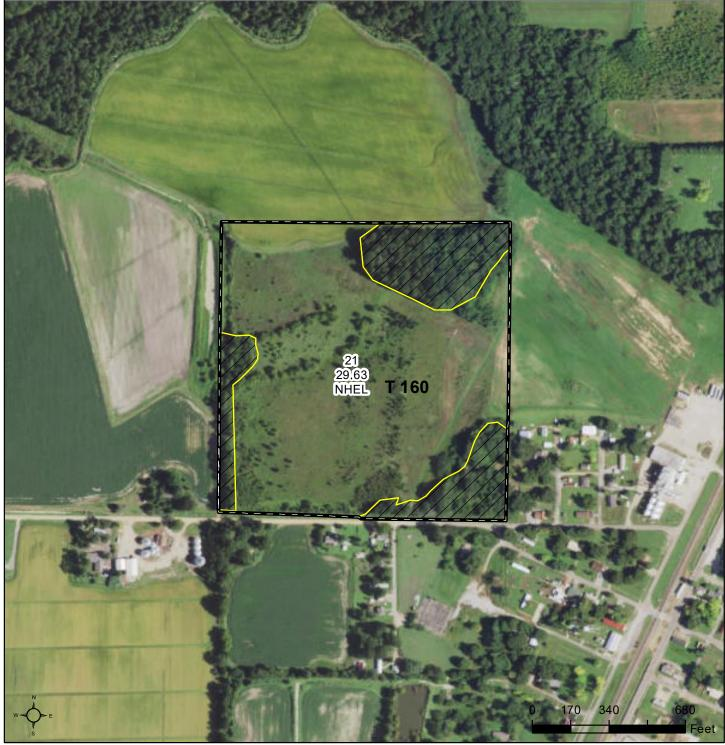
AREA VIEW



TOPOGRAPHY







Common Land Unit Cropland Non-cropland Conservation Reserve Program

Imagery Year: 2019

2020 Program Year Map Created July 23, 2021

> Farm **5005** Tract **160**

Tract Boundary

United States Department of Agriculture (USDA) Farm Service Agency (FSA) maps are for FSA Program administration only. This map does not represent a legal survey or reflect actual ownership; rather it depicts the information provided directly from the producer and/or National Agricultural Imagery Program (NAIP) imagery. The producer accepts the data 'as is' and assumes all risks associated with its use. USDA-FSA assumes no responsibility for actual or consequential damage incurred as a result of any user's reliance on this data outside FSA Programs. Wetland identifiers do not represent the size, shape, or specific determination of the area. Refer to your original determination (CPA-026 and attached maps) for exact boundaries and determinations or contact USDA Natural Resources Conservation Service (NRCS).

		FARM:	5005	5	
Arkansas	U.S. Department of Agriculture	Prepared:	9/7/21	8:49 AM	
Poinsett	Farm Service Agency	Crop Year:	2021		
Report ID: FSA-156EZ	Abbreviated 156 Farm Record	Page:	3 of	3	
DICCI AIMED. This is data autrasted from	the web form database. Recause of potential messaging failures in MIDAS	this data is not quarant	eed to	he an accur	ate

DISCLAIMER: This is data extracted from the web farm database. Because of potential messaging failures in MIDAS, this data is not guaranteed to be an accurate and complete representation of data contained in the MIDAS system, which is the system of record for Farm Records.

Tract Number: 160 Description C9/1B

FSA Physical Location : Poinsett, AR

ANSI Physical Location: Poinsett, AR

BIA Range Unit Number:

HEL Status: NHEL: no agricultural commodity planted on undetermined fields

Wetland Status: Tract does not contain a wetland

WL Violations: None

Farmland 38.63	Cropland 29.63	DCP Cropland 29.63	WBP 0.0	WRP 0.0	EWP 0.0	CRP Cropland 0.0	GRP 0.0
State Conservation	Other Conservation	Effective DCP Cropland		Double cropped	MPL/FWP		
0.0	0.0	29.63		0.8	0.0		

	Сгор	Base Acreage	PLC Yield	CCC-505 CRP Reduction
	RICE-LONG GRAIN	13.73	6007	0.00
	RICE-MED GRAIN	3.11	6007	0.00
	SOYBEANS	12.87	34	0.00
	Total Base Acres:	29.71		
Owners:	WHITE OAKS BAYOU	DEVIEW LLC		
Other Pro	oducers: None			

LAND COMPANY

CONTACT: JOEL WHICKER

M: 501-658-0658 E: joel@alluvialland.com

WWW.ALLUVIALLAND.COM